

Agenda

Opening Remarks

• Michael D. Polensek | Council Member, Ward 8

Introduction

- Richard J. Switalski, PE | Administrative Manager, City of Cleveland
- Paul Fatica, PE | Project Manager, City of Cleveland

Project Review

• Douglas Blank, PE | Designer, Michael Baker International

Questions & Comments





Project Area







Project Review

Construction:

- \$8,631,663, awarded to Karvo Companies, Inc.
- Ohio Department of Transportation will manage construction
 - D12.public.information@dot.ohio.gov or call (216)-584-2005

Funding Sources:

- Federal Transportation Alternatives (TA) funds \$3,437,912
- Ohio Public Works Commission \$2,923,500
- City of Cleveland Road and Bridge Bonds and Public Utilities Estimated \$2,270,251

Wards:

- 8 Council Member Michael D. Polensek
- 10 Council Member Anthony T. Hairston





Project Facts

Project Schedule:

Design Completion
October 2022

Bid/Award March 2023

Construction Starts
May 2023

Estimated Construction Completion October 2024

Project Work Scope:

• St. Clair to I-90: Narrow and rehabilitate road by resurfacing pavement and reconstruction of drainage facilities

• **I-90 to Lakeshore:** Road is not narrowed. Rehabilitate road by resurfacing pavement and reconstruction of drainage facilities.

General Conditions:

- Permitted Working Hours are 7am 7pm per City noise ordinance
- Access to driveways will be maintained, in coordination with construction activities
- If short-term closures are needed at side streets or driveways, special notice will be given
- The contractor will keep the streets as clean as possible, using water and street sweeping

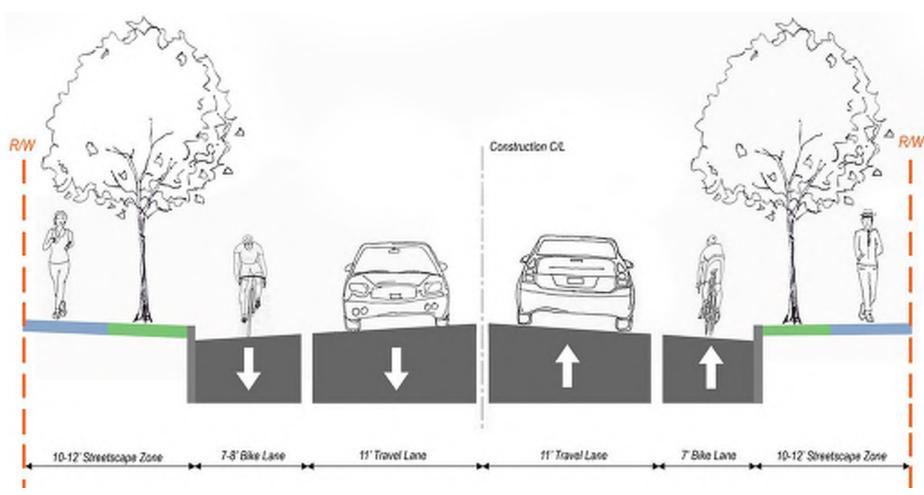




Roadway Configuration - St. Clair to 1-90







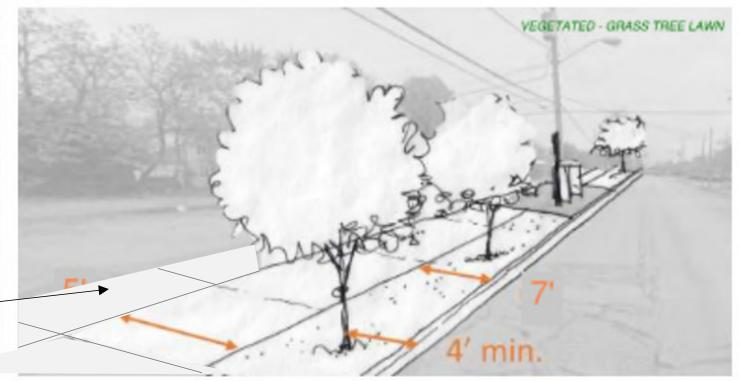






Sidewalk Configuration - St. Clair to 1-90



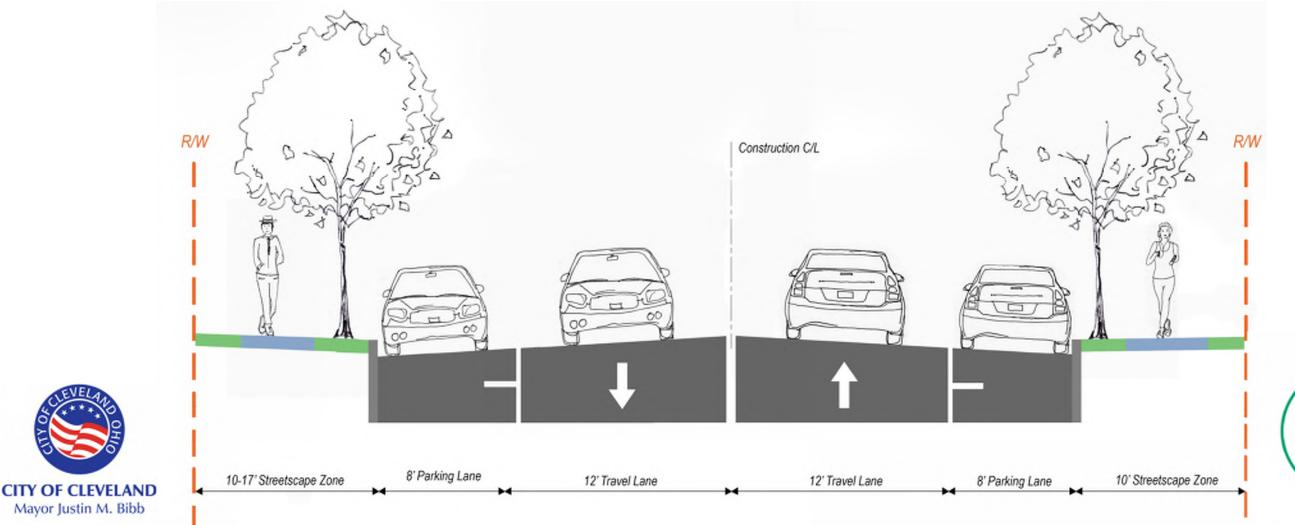


Existing sidewalk outside city Right-of-Way may remain, be replaced due to condition, or be removed to ensure an ADA compliant walkway is provided



Roadway Configuration - 1-90 to Lakeshore





Mayor Justin M. Bibb

Existing Conditions - 1-90 to Lakeshore





East 140th Street Rehabilitation & Streetscape Project



Streetscape - I-90 to Lakeshore




- Curb and sidewalk
 (back slabs) in good
 condition to remain.
 Sidewalk slab
 replacements of curb
 and walk where
 condition dictates.
- Existing paved treelawn (front slabs) to be sawcut and removed.





Abandoned Drive Apron Removal









Roadway Configuration - Aspinwall



 East 140th/Aspinwall northeast corner reconstruction







BENCH (TYP. ~3 AT GATEWAYS)



SPECIALTY PAVING - SEAMLESS STAMPED CONCRETE IS BASE OPTION



TRASH RECEPTACLES





PROPOSED TRANSIT STOP SKETCH



BIKE RACKS (4 LOOPS AT TRANSIT STOPS)











- Enhanced Transit Stop
- Gateway Feature













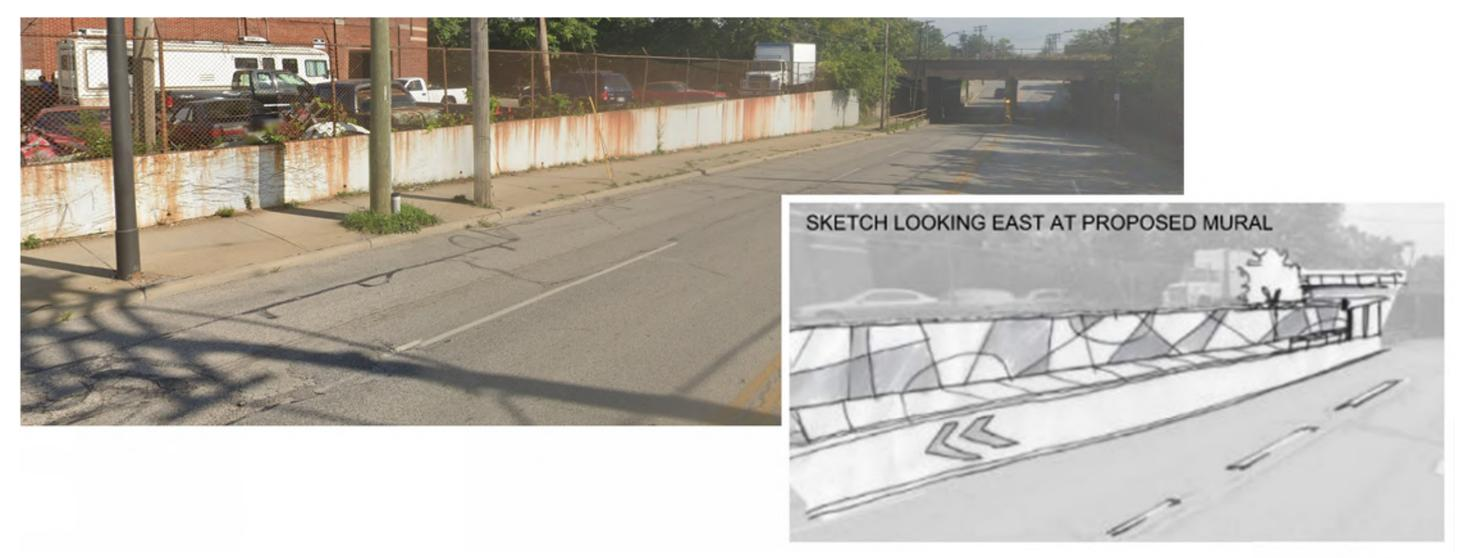








Public Art







Waterline Replacement

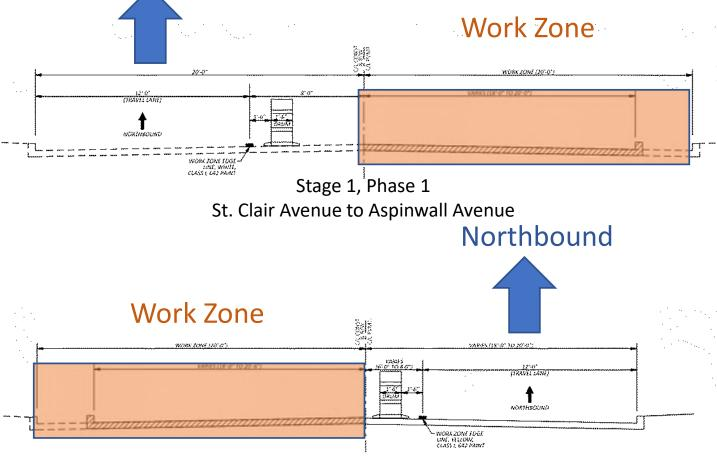


Note – All service connections (city side) will be replaced from St. Clair to Westropp.

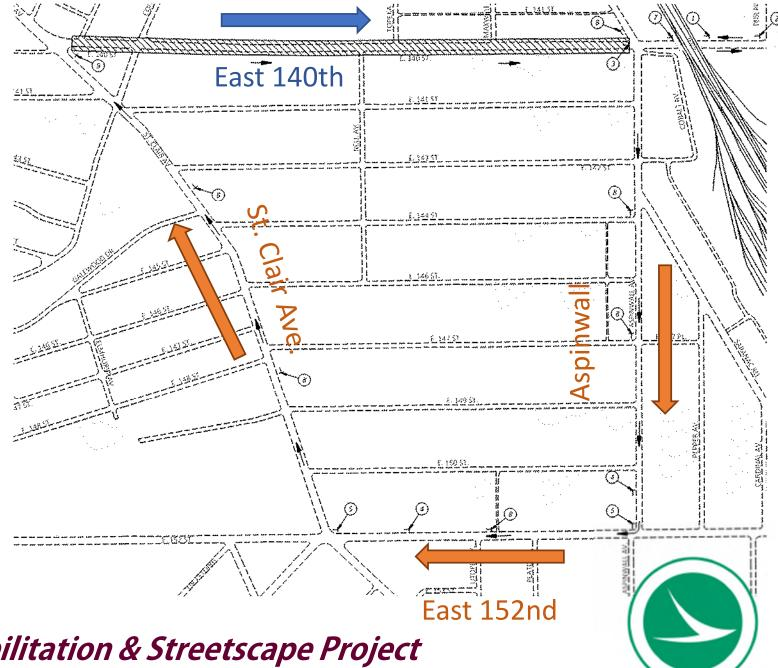




Northbound Southbound Detour - Stage 1

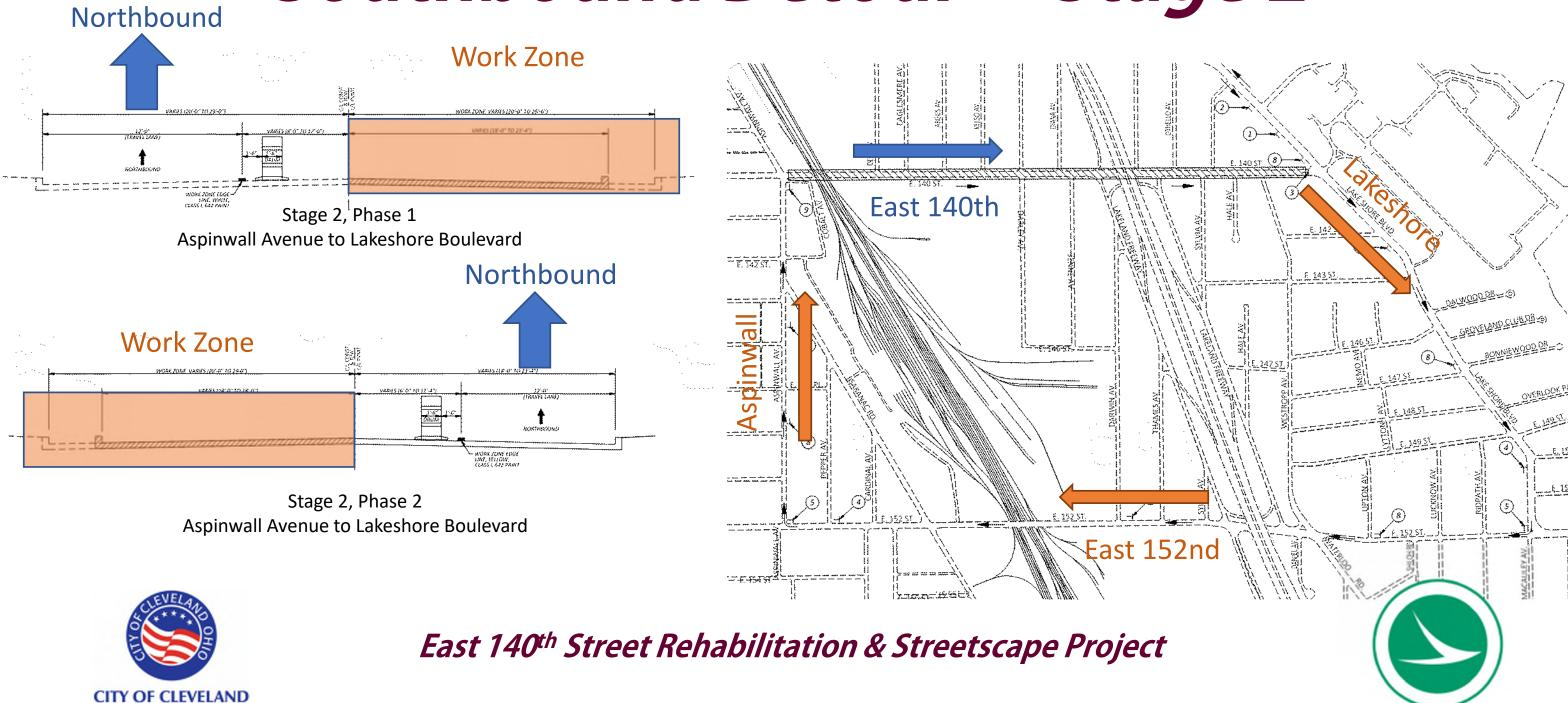


Stage 1, Phase 2 St. Clair Avenue to Aspinwall Avenue





Southbound Detour - Stage 2



Mayor Justin M. Bibb

Traffic Signals



East 140th & Nell Avenue: Remove overhead beacons and replace with FYG signage and RRFBs on East 140th.





Traffic Signals

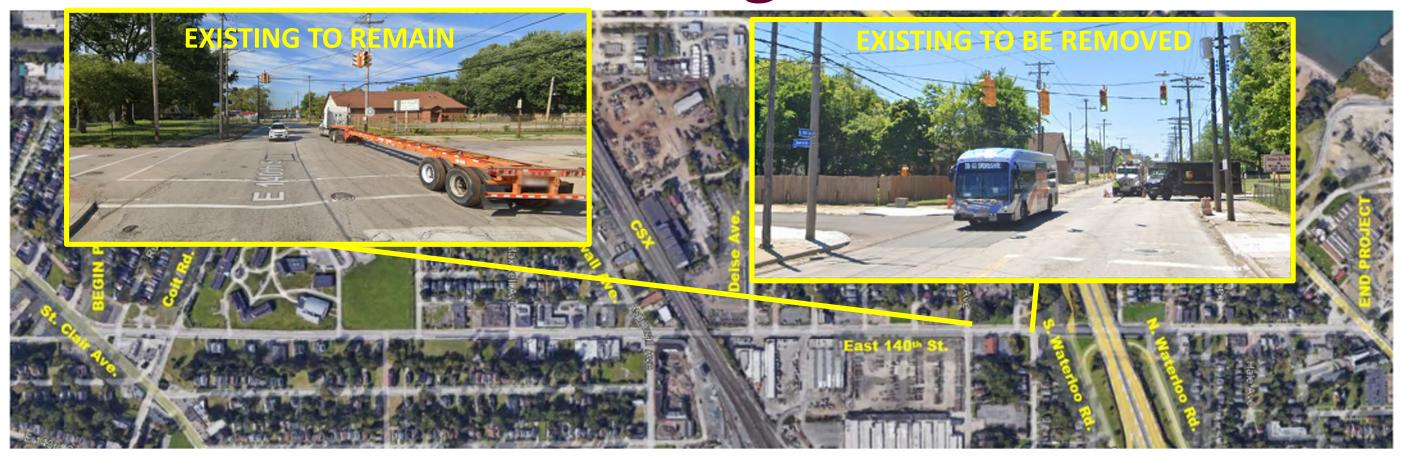


East 140th & Argus Avenue: Remove traffic signal and replace with FYG signage and RRFBs on East 140th.





Traffic Signals



East 140th & Darley Avenue: Retain traffic signal East 140th & Jenne Avenue: Remove traffic signal.





